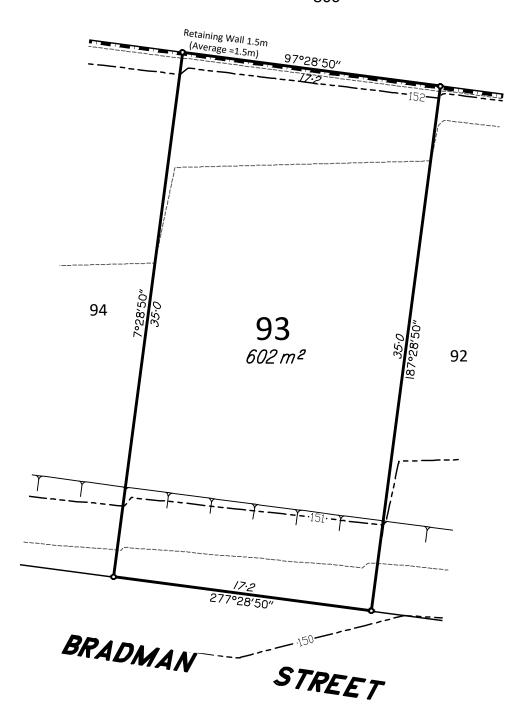


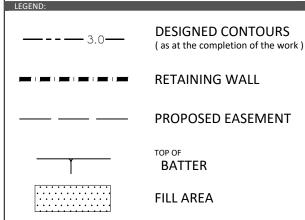
800



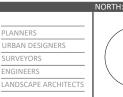
## **IMPORTANT NOTES**

- (1) This plan was produced for the exclusive use of DFC (Project Management) PTY LTD It is to be used as an attachment under the Land Sales Act to sell freehold land off the plan.
- (2) This plan shows details of Proposed Allotment 93 as described as part of Lot 1 on RP230991 situated in the Locality of D'Aguilar, Moreton Bay Regional Council.
- (3) All dimensions, areas and easements are subject to final registration of the survey plan.
- (4) Purchasers should contact the local authority to verify levels and the location of services before submitting building plans for approval.
- (5) The subject site may be affected by building envelope requirements. Purchasers should refer to the Reconfiguration of a Lot and/or Material Change of Use approvals as applicable.
- (6) Engineering design is derived from JFP Urban Consultants information, dated 16th September 2021.
- (7) Proposed Lot Layout taken from JFP ROL plan M2584P\_DA1R1 I dated 6th November 2019 Approved on 20/12/2019 by Moreton Bay Regional
- (8) These notes form an integral part of this plan. If others use this information, they should be advised of its purpose and limitations.
- (9) This plan may not be reproduced unless these notes are included.

Contour Interval: 0.5m







NORTH:	SCALE:		_		_	_			ISSUES:	
N N	SCALE: @ SCALE 1:250 THIS SCALE:	at (A3) SHOW	5			. ,	15	17.5	130 23.	
	SURVEYED DRAWN	JFP TLP	CHECKED APPROVED	MC AJM	-	MGA Zone 5 M) PM5118		.51	A ORIGI	NAL ISSUE DETAILS:

**DISCLOSURE PLAN** DFC (Project Management) Pty Ltd

06-10-2021 TLP

**ARCHERS WAY - STAGE 3** 

M2584 11/93 A 1 OF 1 M4057-11A Stg3 Disclosure.dwg

20-80 CASH STREET, D'AGUILAR 6th October, 2021 DATE: INIT: